

Massachusetts Department of Environmental Protection Source Water Assessment and Protection (SWAP) Report for

Ayer DPW Water Division

What is SWAP?

The Source Water Assessment Protection (SWAP) program, established under the federal Safe Drinking Water Act, requires every state to:

- inventory land uses within the recharge areas of all public water supply sources;
- assess the susceptibility of drinking water sources to contamination from these land uses; and
- publicize the results to provide support for improved protection.

Susceptibility and Water Quality

Susceptibility is a measure of a water supply's potential to become contaminated due to land uses and activities within its recharge area.

A source's susceptibility to contamination does *not* imply poor water quality.

Water suppliers protect drinking water by monitoring for more than 100 chemicals, disinfecting, filtering, or treating water supplies, and using source protection measures to ensure that safe water is delivered to the tap.

Actual water quality is best reflected by the results of regular water tests. To learn more about your water quality, refer to your water supplier's annual C onsumer Confidence Reports.

Table 1: Public Water System Information

PWS Name	Ayer DPW Water Division				
PWS Address	Brook Street				
City/Town	Ayer, Massachusetts				
PWS ID Number	2019000				
Local Contact	Richard Linde				
Phone Number	(978) 772-0666				

Introduction

We are all concerned about the quality of the water we drink. Drinking water wells may be threatened by many potential contaminant sources, including storm runoff, road salting, and improper disposal of hazardous materials. Citizens and local officials can work together to better protect these drinking water sources.

Purpose of this report:

This report is a planning tool to support local and state efforts to improve water supply protection. By identifying land uses within water supply protection areas that may be potential sources of contamination, the assessment helps focus protection efforts on appropriate best management practices (BMPs) and drinking water source protection measures.

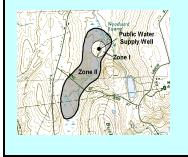
Refer to Table 3 for Recommendations to address potential sources of contamination. Department of Environmental Protection (DEP) staff are available to provide information about funding and other resources that may be available to your community.

This report includes the following sections:

- 1. Description of the Water System
- 2. Land Uses within Protection Areas
- 3. Source Water Protection Conclusions and Recommendations
- 4. Appendices

What is a Protection Area?

A well's water supply protection area is the land around the well where protection activities should be focused. Each well has a Zone I protective radius and a Zone II protection area.



Glossary

Aquifer: An underground waterbearing layer of permeable material that will yield water in a usable quantity to a well.

Hydrogeologic Barrier: An underground layer of impermeable material (i.e. clay) that resists penetration by water.

Recharge Area: The surface area that contributes water to a well.

Zone I: The area closest to a well; a 100 to 400 foot radius proporti onal to the well's pumping rate. This area should be owned or controlled by the water supplier and limited to water supply activities.

Zone II: The primary recharge area for the aquifer. This area is defined by hydrogeologic studies that must be approved by DEP. Refer to the attached map to determine the land within your Zone II.

Section 1: Description of the Water System

Zone II #: 180	Susceptibility: High
Well Names	Source IDs
Grove Pond Well #1	2019000-01G
Grove Pond Well #2	2019000-02G

Zone II #: 429	Susceptibility: High
Well Names	Source IDs
Spectacle Pond Well #1	2019000-03G
Spectacle Pond Well #2	2019000-04G

The Town of Ayer obtain its water supply from two gravel packed wells at Grove Pond, and two gravel packed wells at Spectacle Pond. Each well has a Zone I of 400 feet. The wells are located in an aquifer with a high vulnerability to contamination due to the absence of hydrogeologic barriers (i.e. clay) that can prevent contaminant migration. Please refer to the attached map to view the boundaries of the Zone II.

All four wells have potassium permanganate added for corrosion control. For current information on monitoring results and treatment, please contact the Public Water System contact person listed above in Table 1 for a copy of the most recent Consumer Confidence Report. Drinking water monitoring reporting data are also available on the web at http://www.epa.gov/safewater/ccr1.html.

Section 2: Land Uses in the Protection Areas

The Zone IIs for Ayer DPW Water Division is a mixture of residential, commercial, and light industrial land uses (refer to attached map for details). Land uses and activities that are potential sources of contamination are listed in Table 2, with further detail provided in the Table of Regulated Facilities and Table of Underground Storage Tanks in Appendix B.

Key Land Uses and Protection Issues include:

- 1. Inappropriate activities in Zone Is. Residential land uses
- 3. Transportation corridors
- 4. Hazardous materials storage and use
- 5. Oil or hazardous material contamination sites
- 6. Comprehensive wellhead protection planning
- 7. Agricultural activities

The overall ranking of susceptibility to contamination for the system is high, based on the presence of at least one high threat land use within the water supply protection areas, as seen in Table 2.

1. Inappropriate Activities in Zone Is – The Zone I for each of the wells is a 400 foot radius around the wellhead. Massachusetts drinking water regulations

(310 CMR 22.00 Drinking Water) requires public water suppliers to own the Zone I, or control the Zone I through a conservation restriction. The four (4) Zone Is for the wells are not owned by the public water system. Only water supply activities are allo wed in the Zone I. An easement to restrict activities in the Zone 1 was obtained from the Army National Guard for wells #1 and 2. Many public water supplies were developed prior to the Department's regulations and contain non water supply activities such as homes and public roads. The following non water supply activities occur in the Zone Is of the system wells:

Zone Is: - Grove Pond Wells (Wells 01G & 02G) -These wells have local roads and parking spaces within their Zone 1s.

Zone I Recommendations:

- ✓ To the extent possible, remove all non water supply activities from the Zone Is to comply with DEP's Zone I requirements.
- \checkmark Do not use road salt within the Zone Is.
- \checkmark Keep any new non water supply activities out of the Zone I.

2. Residential Land Uses – Approximately 12% of the Zone II consists of residential areas. None of the areas have public sewers, and so all use septic systems. If managed improperly, activities associated with residential areas can contribute to drinking water contamination. Common potential sources of contamination include:

- **Septic Systems** Improper disposal of household hazardous chemicals to septic systems is a potential source of contamination to the groundwater because septic systems lead to the ground. If septic systems fail or are not properly maintained they can be a potential source of microbial contamination.
- Household Hazardous Materials Hazardous materials may include automotive wastes, paints, solvents, pesticides, fertilizers, and other substances. Improper use, storage, and disposal of chemical products used in homes are potential sources of contamination.
- Heating Oil Storage Several of the homes have fuel oil in aboveground storage tanks in their basement. If managed

Benefits of Source Protection

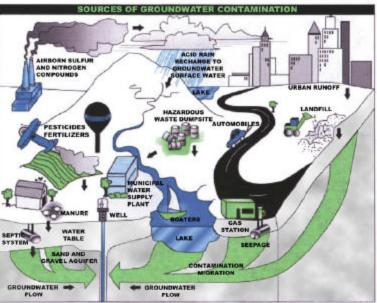
Source Protection helps protect public health and is also good for fiscal fitness:

- Protects drinking water quality at the source
- Reduces monitoring costs through the DEP Waiver Program
- Treatment can be reduced or avoided entirely, saving treatment costs
- Prevents costly contamination clean-up
- Preventing contamination saves costs on water purchases, and expensive new source development

Contact your regional DEP office for more information on Source Protection and the Waiver Program.

improperly, Underground and Aboveground Storage Tanks (UST and AST) can be potential sources of contamination due to leaks or spills of the fuel oil they store.

- Stormwater Catch basins transport stormwater from roadways and adjacent properties to the ground. As flowing stormwater travels, it picks up debris and contaminants from streets and lawns. Common potential contaminants include lawn chemicals, pet waste, and contaminants from automotive leaks, maintenance, washing, or accidents.
- **Residential Land Use Recommendations:**
- ✓ Educate residents on best management practices (BMPs) for protecting water



2000 The Groundwater Foundation. Illustrated by C. Massfield, The Groundwater Foundation

supplies. Distribute the fact sheet "Residents Protect Drinking Water" available in Appendix A and on www.mass.gov/dep/brp/dws/protect.htm, which provides BMPs for common residential issues.

- ✓ Work with planners to control new residential developments in the water supply protection areas.
- ✓ Promote BMPs for stormwater management and pollution controls.

3. Transportation Corridors - Route 2A runs through the Zone IIs just northeast of wells # 1 & 2, and southwest of wells #3 & 4. Local roads are common throughout the Zone IIs. Roadway construction, maintenance, and typical highway use can all be potential sources of contamination. Accidents can lead to spills of gasoline and other potentially dangerous transported chemicals. Roadways are frequent sites for illegal dumping of hazardous or other potentially harmful wastes. De-icing salt, automotive chemicals and other debris on roads are picked up by stormwater and wash in to catchbasins.

Transportation Corridor Recommendations:

- ✓ Identify stormwater drains and the drainage system along transportation corridors. Wherever possible, ensure that drains discharge stormwater outside of the Zone II.
- ✓ Work with the Town and State to have catch basins inspected, maintained, and cleaned on a regular schedule. Street sweeping reduces the amount of potential contaminants in runoff.
- ✓ Work with local emergency response teams to ensure that any spills within the Zone II can be effectively contained.
- ✓ If storm drainage maps are available, review the maps with emergency response teams. If maps aren't yet available, work with town officials to investigate mapping options such as the upcoming Phase II Stormwater Rule requiring some communities to complete stormwater mapping.

4. Hazardous Materials Storage and Use – Six percent of the land area within the Zone IIs is commercial or industrial land uses. Many small businesses and industries use hazardous materials, produce hazardous waste products, and/or

What are "BMPs?"

Best Management Practices (BMPs) are measures that are used to protect and improve surface water and groundwater quality. BMPs can be <u>structural</u>, such as oil & grease trap catch basins, <u>nonstructural</u>, such as hazardous waste collection days or <u>managerial</u>, such as employee training on proper disposal procedures.

store large quantities of hazardous materials in UST/AST. If hazardous materials are improperly stored, used, or disposed, they become potential sources of contamination. Hazardous materials should <u>never</u> be disposed of to a septic system or floor drain leading directly to the ground.

Hazardous Materials Storage and Use Recommendations:

- Educate local businesses on best management practices for protecting water supplies. Distribute the fact sheet "Businesses Protect Drinking Water" available in Appendix A and on www.mass.gov/dep/brp/dws/protect.htm, which provides BMP's for common business issues.
- ✓ Work with local businesses to register those facilities that are unregistered generators of hazardous waste or waste oil. Partnerships between businesses, water suppliers, and communities enhance successful public drinking water protection practices.

(Continued on page 7)



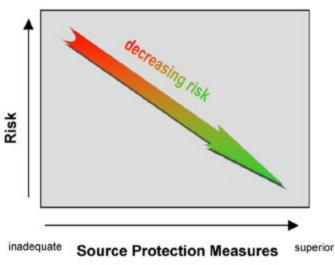


Figure 2: Risk of contamination decreases as source protection increases. This is true for public water systems of any susceptibility ranking, whether High, Moderate, or Low.

Potential Source of Contamination vs. Actual Contamination

The activities listed in Table 2 are those that typically use, produce, or store contaminants of concern, which, <u>if managed</u> <u>improperly</u>, are potential sources of contamination (PSC).

It is important to understand that a release may never occur from the potential source of contamination provided facilities are using best management practices (BMPs). If BMPs are in place, the actual risk may be lower than the threat ranking identified in Table 2. Many potential sources of contamination are regulated at the federal, state and/or local levels, to further reduce the risk.

Table 2: Land Use in the Protection Areas (Zones I and II)

For more information, refer to Appendix B: Regulated Facilities within the Water Supply Protection Area

Activities	Quantity	Zone 11 #	Threat*	Potential Source of Contamination
Agricultural				
Fertilizer Storage or Use	Several	180	М	Fertilizers: leaks, spills, improper handling, or over-application
Livestock Operations	One	180	М	Manure (microbial contaminants): improper handling
Landscaping	Several	All	М	Fertilizers and pesticides: leaks, spills, improper handling, or over-application
Manure Storage or Spreading	One	180	Н	Manure (microbial contaminants): improper handling
Nurseries	One	All	М	Fertilizers, pesticides, and other chemicals: leaks, spills, improper handling, or over-application
Pesticide Storage or Use	One	429	Н	Pesticides: leaks, spills, improper handling, or over-application
Commercial				
Gas Stations	Two	180	Н	Automotive fluids and fuels: spills, leaks, or improper handling or storage
Service Stations/ Auto Repair Shops	Three	All	Н	Automotive fluids and solvents: spills, leaks, or improper handling
Truck Terminals	One	All	Н	Fuels and maintenance chemicals: spills, leaks, or improper handling
Cemeteries	One	429	М	Over-application of pesticides: leaks, spills, improper handling; historic embalming fluids
Funeral Homes	One	180	L	Hazardous chemicals: spills, leaks, or improper handling
Golf Courses	One	180	М	Fertilizers or pesticides: over-application or improper handling
Railroad Tracks And Yards	One	All	Н	Herbicides: over-application or improper handling; fuel storage, transported chemicals, and maintenance chemicals: leaks or

Table 2: Land Use in the Protection Areas (Zones Land II)(Continued)

For more information, refer to Appendix B: Regulated Facilities within the Water Supply Protection Area

Activities Quant		Quantity Zone 11 #		Potential Source of Contamination		
Repair Shops (Engine, Appliances,	Several	All	Н	Engine fluids, lubricants, and solvents: spills, leaks, or improper handling or storage		
Research Laboratories	One	180	М	Laboratory chemicals and wastes: spills, leaks, or improper handling or storage		
Industrial						
Asphalt, Coal Tar, And Concrete Plants	One	429	М	Hazardous chemicals and wastes: spills, leaks, or improper handling or storage		
Electronics/Electrical Manufacturers	One	180	Н	Chemicals and process wastes: spills, leaks, or improper handling or storage		
Electroplaters	One	180	Н	Solvents and other chemicals: spills, leaks, or improper handling or storage		
Food Processors	Two/Three	180/ 429	L	Cleaners, other chemicals, microbial contaminants: spills, leaks, or improper handling or storage		
Fuel Oil Distributors	One	429	Н	Fuel oil: spills, leaks, or improper handling or storage		
Hazardous Materials Storage	One	180	Н	Hazardous materials: spills, leaks, or improper handling or storage		
Hazardous Waste Storage, Treatment and	One	180	Н	Hazardous materials: spills, leaks, or improper handling or storage		
Industry/Industrial Parks	One	All	Н	Industrial chemicals and metals: spills, leaks, or improper handling or storage		
Jewelry or Metalplating	One	180	Н	Solvents, other chemicals, and process wastes: spills, leaks, or improper handling or storage		
Machine/Metalworking Shops	One	All	Н	Solvents and metal tailings: spills, leaks, or improper handling		
Petroleum Storage Facilities / Fossil Fuel	One	429	Н	Petroleum products and equipment maintenance chemicals: spills, leaks, or improper handling or storage		
Plastic Manufacturers	Three	180	Н	Solvents, resins and process wastes: spills, leaks, or imprope handling or storage		
Residential						
Fuel Oil Storage (at residences)	Several	All	М	Fuel oil: spills, leaks, or improper handling		
Lawn Care / Gardening	Several	All	М	Pesticides: over-application or improper storage and disposal		
Septic Systems / Cesspools	Several	All	М	M Hazardous chemicals: microbial contaminants, and improper disposal		

✓ Educate local businesses on Massachusetts floordrain requirements. See brochure "Industrial Floor Drains" for more information.

5. Presence of Oil or Hazardous Material Contamination Sites – The Zone II contains DEP Tier Classified Oil and/or Hazardous Material Release Sites indicated on the map as Release Tracking Numbers 2-00160, 2-10019. Refer to the attached map and Appendix 3 for more information.

Oil or Hazardous Material Contamination Sites Recommendation:

✓ Monitor progress on any ongoing remedial action conducted for the known oil or contamination sites.

6. Agricultural Activites – There are several farms on the western edge of the Zone II. Pesticides and fertilizers have the potential to contaminate a drinking water source if improperly stored, applied, or disposed. If not contained or applied properly, animal waste from barnyards, manure pits and field application are potential sources of contamination to ground and surface water.

Agricultural Activities Recommendation:

Work with farmers in your protection areas to make them aware of your water supply and to encourage the use of a US Natural Resources Conservation Service farm plan to protect water supplies.

7. Protection Planning – Currently, the Town does not have water supply protection controls that meet DEP's Wellhead Protection regulations 310 CMR 22.21(2). Protection planning protects drinking water by managing the land area that supplies water to a well. A Wellhead Protection Plan coordinates community efforts, identifies protection strategies, establishes a timeframe for implementation, and provides a forum for public participation. There are resources available to help communities develop a plan for protecting drinking water supply wells.

Protection Planning Recommendations:

- ✓ Develop a Wellhead Protection Plan. Establish a protection team, and refer them to http://mass.gov/dep/brp/dws/protect.htm for a copy of DEP's guidance, "Developing a Local Wellhead Protection Plan".
- \checkmark Coordinate efforts with local officials to compare local wellhead protection

Top 5 Reasons to Develop a Local Wellhead Protection Plan

• Reduces Risk to Human Health

• Cost Effective! Reduces or Eliminates Costs Associated With:

• Increased groundwater monitoring and treatment

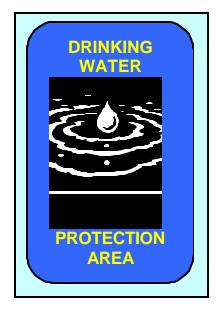
• Water supply clean up and remediation

- Replacing a water supply
- Purchasing water

• Supports municipal bylaws, making them less likely to be challenged

• Ensures clean drinking water supplies for future generations

• Enhances real estate values – clean drinking water is a local amenity. A community known for its great drinking water in a place people want to live and businesses want to locate.



controls with current MA Wellhead Protection Regulations 310 CMR 22.21 (2). If there are no local controls or they do not meet the current regulations, adopt controls that meet 310 CMR 22.21(2). For more information on DEP land use controls see http://mass.gov/dep/brp/dws/protect.htm.

✓ If local controls do not regulate floordrains, be sure to include floordrain controls that meet 310 CMR 22.21(2).

Other land uses and activities within the Zone II that have include auto repair shops, gas stations, and schools. Refer to Table 2 and Appendix 2 for more information about these land uses.

Identifying potential sources of contamination is an important initial step in protecting your drinking water sources. Further local investigation will provide more in-depth information and may identify new land uses and activities that are potential sources of contamination. Once potential sources of contamination are identified, specific recommendations like those below should be used to better protect your water supply.

Protection Measures	Status	Recommendations		
Zone I				
Does the Public Water Supplier (PWS) own or control the entire Zone I?	YES	Follow Best Management Practices (BMP's) that focus on good housekeeping, spill prevention, and operationa practices to reduce the use and release of hazardous materials.		
Is the Zone I posted with "Public Drinking Water Supply" Signs?	YES	Additional economical signs are available from the Northeast Rural Water Association (802) 660-4988.		
Is Zone I regularly inspected?	YES	Continue daily inspections of drinking water protection areas.		
Are water supply-related activities the only activities within the Zone I?	NO	Continue monitoring non-water supply activities in Zone Is.		
Municipal Controls (Zoning Bylaws, H	lealth Regu	lations, and General Bylaws)		
Does the municipality have Wellhead Protection Controls that meet 310 CMR 22.21(2)?		The Town "Aquifer Protection District" bylaw meets DEP's best efforts for wellhead protection. Refer to www.state.ma.us/dep/brp/dws/ for model bylaws and health regulations, and current regulations.		
Do neighboring communities protect the Zone II areas extending into their NO communities?		Work with neighboring municipalities to include Zone IIs in their wellhead protection controls.		
Planning				
Does the PWS have a Wellhead Protection Plan?	YES	Develop a wellhead protection plan. Follow "Developing a Local Wellhead Protection Plan" available at: www. state.ma.us/dep/brp/dws/.		
Does the PWS have a formal "Emergency Response Plan" to deal with spills or other emergencies?		Augment plan by developing a joint emergency respons plan with fire department, Board of Health, DPW, and local and state emergency officials. Coordinate emergency response drills with local teams.		
Does the municipality have a wellhead protection committee?	YES	Establish committee; include representatives from citizens' groups, neighboring communities, and the business community.		
Does the Board of Health conduct inspections of commercial and industrial activities?	YES	For more guidance see "Hazardous Materials Management: A Community's Guide" at www.state.ma.us/ dep/brp/dws/files/hazmat.doc		
Does the PWS provide wellhead NO		Aim additional efforts at commercial, industrial and municipal uses within the Zone II.		

Table 3: Current Protection and Recommendations

Section 3: Source Water Protection Conclusions and Recommendations

Current Land Uses and Source Protection:

As with many water supply protection areas, the system Zone IIs contain potential sources of contamination. However, source protection measures reduce the risk of actual contamination, as illustrated in Figure 2. The water supplier is commended for taking an active role in promoting source protection measures in the Water Supply Protection Areas through:

- The acquisition of 4.25 acres on Cold Springs Brook, behind the Richardson Road Department of Public Works facility.
- Taking an active role in reducing sodium levels in the Bomil Wells by working with the Mass Highway Department on the Route 3 expansion project and on the salt storage facility.
- Containing the fiberglass underground potassium hydroxide (a water treatment plant chemical) tanks at the Bomil Wells within cement vaults, thereby meeting current underground storage tank standards.

Source Protection Recommendations:

To better protect the sources for the future:

- ✓ Inspect the Zone I regularly, and when feasible, remove any non-water supply activities.
- ✓ Educate residents on ways they can help you to protect drinking water sources.
- ✓ Work with emergency response teams to ensure that they are aware of the stormwater drainage in your Zone II and to cooperate on responding to spills or accidents.
- ✓ Partner with local businesses to ensure the proper storage, handling, and disposal of hazardous materials.
- ✓ Monitor progress on any ongoing remedial action conducted for the known oil or contamination sites.
- ✓ Work with farmers in your protection areas to make them aware of your water supply and to encourage the use of a NRCS farm plan to protect water supplies.
- ✓ Develop and implement a Wellhead Protection Plan.

Conclusions:

These recommendations are only part of your ongoing local drinking water source protection. Additional source protection recommendations are listed in Table 3, the Key Issues above and Appendix A.

For More Information

Contact Anita Wolovick in DEP's Wilmington Office at (978) 661-7768 for more information and assistance on improving current protection measures.

Copies of this report have been provided to the public water supplier, board of health, and the town. DEP staff, informational documents, and resources are available to help you build on this SWAP report as you continue to improve drinking water protection in your community. The Department's Wellhead Protection Grant Program and Source Protection Grant Program provide funds to assist public water suppliers in addressing water supply source protection through local projects. Protection recommendations discussed in this document may be eligible for funding under the Grant Program. Please

What is a Zone III?

A Zone III (the secondary recharge area) is the land beyond the Zone II from which surface and ground water drain to the Zone II and is often coincident with a watershed boundary.

The Zone III is defined as a secondary recharge area for one or both of the following reasons:

- 1. The low permeability of underground water bearing materials in this area significantly reduces the rate of groundwater and potential contaminant flow into the Zone II.
- 2. The groundwater in this area discharges to a surface water feature such as a river, rather than discharging directly into the aquifer.

The land uses within the Zone III are assessed only for sources that are shown to be groundwater under the direct influence of surface water.

Additional Documents:

To help with source protection efforts, more information is available by request or online at mass.gov/dep/brp/dws including:

1. Water Supply Protection Guidance Materials such as model regulations, Best Management Practice information, and general water supply protection information.

2. MA DEP SWAP Strategy

3. Land Use Pollution Potential Matrix

4. Draft Land/Associated Contaminants Matrix

note: each spring DEP posts a new Request for Response for the grant program (RFR).

Other grants and loans are available through the Drinking Water State Revolving Loan Fund, the Clean Water State Revolving Fund, and other sources. For more information on grants and loans, visit the Bureau of Resource Protection's Municipal Services web site at: http://mass.gov/dep/brp/mf/mfpubs.htm.

The assessment and protection recommendations in this SWAP report are provided as a tool to encourage community discussion, support ongoing source protection efforts, and help set local drinking water protection priorities. Citizens and community officials should use this SWAP report to spur discussion of local drinking water protection measures. The water supplier should supplement this SWAP report with local information on potential sources of contamination and land uses. Local information should be maintained and updated periodically to reflect land use changes in the Zone II. Use this information to set priorities, target inspections, focus education efforts, and to develop a long-term drinking water source protection plan.

Section 4: Appendices

- A. Protection Recommendations
- B. Regulated Facilities within the Water Supply Protection Area
- C. Table of Tier Classified Oil and/or Hazardous Material Sites within the Water Supply Protection Areas
- D. Additional Documents on Source Protection

Table 2: Land Use in the Protection Areas (Zones I and II)(Continued from Page 6)

For more information, refer to Appendix B: Regulated Facilities within the Water Supply Protection Area

Miscellaneous				
Aquatic Wildlife	Several	All	L	Microbial contaminants
Clandestine Dumping	One	180	Н	Debris containing hazardous materials or wastes
Fishing/Boating	One	All	L	Fuel and other chemical spills, microbial contaminants
Landfills and Dumps	One	180	Н	Seepage of leachate
Large Quantity Hazardous Waste Generators	One	All	Н	Hazardous materials and waste: spills, leaks, or improper handling or storage
Military Facilities (Past And Present) Type: National Guard	One	180	Н	Pesticides and herbicides, fuel, chemicals and other materials: spills, le or improper handling or storage; may include ordnance or waste landfil dump sites
Oil or Hazardous Material Sites	2	429		Tier Classified Oil or Hazardous Materials Sites are not ranked due to site-specific character. Individual sites are identified in Appendix B.
Small quantity hazardous waste generators	Several	All	М	Hazardous materials and waste: spills, leaks, or improper handling or storage
Stormwater Drains/ Retention Basins	Several	All	L	Debris, pet waste, and chemicals in stormwater from roads, parking lot and lawns
Superfund Sites	One	180		Oil or hazardous materials and waste: spills, leaks, or improper handlir storage
Tire Dumps	One	429	М	Tires: improper handling or management
Transmission Line Rights-of-Way -	One	429	L	Corridor maintenance pesticides: over-application or improper handlin construction
Transportation Corridors	One	All	М	Fuels and other hazardous materials: accidental leaks or spills; pesticid over-application or improper handling
Underground Storage Tanks	One	All	Н	Stored materials: spills, leaks, or improper handling
Utility Substation Transformers	One	All	L	Chemicals and other materials including PCBs: spills, leaks, or improp handling
Very Small Quantity Hazardous Waste Generator	Several	All	L	Hazardous materials and waste: spills, leaks, or improper handling or storage

Notes:

- 1. When specific potential contaminants are not known, typical potential contaminants or activities for that type of land use are listed. Facilities within the watershed may not contain all of these potential contaminant sources, may contain other potential contaminant sources, or may use Best Management Practices to prevent contaminants from reaching drinking water supplies.
- 2. For more information on regulated facilities, refer to Appendix B: Regulated Facilities within the Water Supply Protection Area information about these potential sources of contamination.
- 3. For information about Oil or Hazardous Materials Sites in your protection areas, refer to Appendix C: Tier Classified Oil and/or Hazardous Material Sites.

* **THREAT RANKING** - The rankings (high, moderate or low) represent the relative threat of each land use compared to other PSCs. The ranking of a particular PSC is based on a number of factors, including: the type and quantity of chemicals typically used or generated by the PSC; the characteristics of the contaminants (such as toxicity, environmental fate and transport); and the behavior and mobility of the pollutants in soils and groundwater.

APPENDIX B: Regulated Facilities Within The Water Supply Protection Area

DEP Permitted Facilities

DEP Facility Number	Facility Name	Street Address	Town	Permitted Activity	Activity Class
131709	CAINS FOODS LP	144 East Main Street	AYER	Hazardous Waste Generator	Very Small Quantity Generator of Hazardous Waste
131709	CAINS FOODS LP	144 East Main Street	AYER	Industrial Waste Water	Industrial Waste Water to Sewer
271170	WHEELABRATOR EOS INC.	49 GROVE POND RD.	AYER	Hazardous Waste Generator	Very Small Quantity Generator of Haz Waste

Note: This appendix includes only those facilities within the water supply protection area(s) that meet state reporting requirements and report to the appropriate agencies. Additional facilities may be located within the water supply protection area(s) that should be considered in local drinking water source protection planning.

Underground Storage Tanks

Facility Name	Address	Town	Description	Tank Type	Tank Leak Detection	Capacity (gal)	Contents
TOWN OF LITTLETON	39 AYER RD.	LITTLETON	MUNICIPAL	2 Wall	Approved In- Tank Monitor	12000	Gasoline
J.P. SULLIVAN	50 BARNUM RD.	AYER	TRUCK/TRANS PORT	2 Wall	Interstitial Space Monitor	10000	DIESEL
M.W. LEAHY	21 WESTFORD RD.	AYER	TRUCK/TRANS PORT	2 Wall	Interstitial Space Monitor	10000	Gasoline

For more information on underground storage tanks, visit the Massachusetts Department of Fire Services web site: http://www.state.ma.us/dfs/ust/ustHome.htm

APPENDIX C – Table of Tier Classified Oil and/or Hazardous Material Sites within the Water Supply Protection Areas

DEP's datalayer depicting oil and/or hazardous material (OHM) sites is a statewide point data set that contains the approximate location of known sources of contamination that have been both reported and classified under Chapter 21E of the Massachusetts General Laws. Location types presented in the layer include the approximate center of the site, the center of the building on the property where the release occurred, the source of contamination, or the location of an on-site monitoring well. Although this assessment identifies OHM sites near the source of your drinking water, the risks to the source posed by each site may be different. The kind of contaminant and the local geology may have an effect on whether the site poses an actual or potential threat to the source.

The DEP's Chapter 21E program relies on licensed site professionals (LSPs) to oversee cleanups at most sites, while the DEP's Bureau of Waste Site Cleanup (BWSC) program retains oversight at the most serious sites. This privatized program obliges potentially responsible parties and LSPs to comply with DEP regulations (the Massachusetts Contingency Plan – MCP), which require that sites within drinking water source protection areas be cleaned up to drinking water standards.

For more information about the state's OHM site cleanup process to which these sites are subject and how this complements the drinking water protection program, please visit the BWSC web page at <u>http://www.state.ma.us/dep/bwsc</u>. You may obtain site -specific information two ways: by using the BWSC Searchable Sites database at <u>http://www.state.ma.us/dep/bwsc/sitelist.htm</u>, or you may visit the DEP regional office and review the site file. These files contain more detailed information, including cleanup status, site history, contamination levels, maps, correspondence and investigation reports, however you must call the regional office in order to schedule an appointment to view the file.

The table below contains the list of Tier Classified oil and/or Hazardous Material Release Sites that are located within your drinking water source protection area.

Table 1: Bureau of Waste Site Cleanup Tier Classified Oil and/or Hazardous Material

 Release Sites (Chapter 21E Sites) - Listed by Release Tracking Number (RTN)

RTN	Release Site Address	Release Site Address Town	
2-11933	AYER OIL CO	AYER	Oil/Hazardous Material
2-12568	CITGO STATION	LITTLETON	Oil/Hazardous Material

For more location information, please see the attached map. The map lists the release sites by RTN.